Mingan Archipelago

L'île aux Perroquets

With an incredible panoramic view of the surrounding waters, this is the perfect place for bird watching and observing marine mammals The island's lighthouse has been run by some of the region's most noteworthy historical



L'île Quarry

A visit to the heart of the island will lead you from one habitat to the next, revealing among other landscapes, fascinating inland cliffs. The Pots de fleurs (flowerpots) monoliths are sure

La Petite île au Marteau

Witness to a time past, the light station adds charm and character to this unique environment. The island provides easy access for hiking, with your family or in a group. You can also

Watshishou Migratory Bird Sanctuary

Experience the wonder



Gulf of St. Lawrence

Area closed when seabirds are nesting

Hiking on Île Nue de Mingan is permitted only along the seashore

Sectors closed to visitors are subject to change

Park boundaries

1076 km 827 km 185 km 10 km **Mingan** 1112 km 863 km 221 km 46 km 36 km Havre-Saint-Pierre 1177 km 928 km 286 km 111 km 101 km 65 km Baie-Johan-Beetz

1233 km 984 km 342 km 167 km 157 km 121 km 56 km **Aguanish** 1262 km 1013 km 371 km 196 km 186 km 150 km 85 km 29 km **Natashquan**

L'île Nue de Mingan

A seemingly desolate landscape is actually one of the most intriguing, an extremely fragile environment called the barrens. Arctic-alpine plants, seabirds, monoliths and fossils abound

La Grande Île

The islands are only accessible by boat. Boat operators recognized by Parks Canada will be identified by this logo: (🛎

This island will spellbind the nature-lover looking for an escape. Peace and tranquility await. Impressive monoliths rise up at the sea's edge: the "Château" (castle), right out of a fairy standing strong through the millennia.

L'île Niapiskau

Here resides the majestic "Madame de Niapisca", named by the poet Roland know more about the origins of these unusual

L'île du Fantôme

Discover a diversity of flora along the trail. You'll be mesmerized by the rounded monoliths, checkered reef flats and marine life commonly seen skirting the shores of this

L'île du Havre

Less than a kilometre offshore from Havre-Saint-Pierre, this island is an initiation into the unique universe of the archipelago. A walk around its perimeter offers a close look at its tall sculpted cliffs and its varied shoreline of long beaches and fossil rich flats.

L'île de la Fausse Passe


Guaranteed to impress, this island's monolith layers, the monoliths and cliffs are rich in

L'île à la Chasse

Rarely visited due to its remoteness, this island offers visitors an experience inspired by the life of Count Henry de Puyjalon. Naturalist extraordinaire, he wrote several works and lived there as a hermit for five years, until his death in 1905. A cross was erected in his honour.

Eastern Islands and Islets

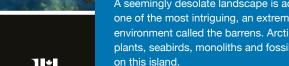
These rose-coloured islands and islets can be seen from viewpoints at Baie Pontbriand and Rivière Corneille. This exceptional area is a preferred nesting site for seabirds and home to the largest migratory bird sanctuary in Quebec













Reception and Interpretation centres

Havre-Saint-Pierre 1010 promenade des Anciens 418-538-3285

Longue-Pointe-de-Mingan 625 rue du Centre 418-949-2126

Park office: 418-538-3331

Camping reservation: 1-877-737-3783 / reservation.pc.gc.ca

National Information Service

1-888-773-8888 / pc.information.pc@canada.ca

parkscanada.gc.ca/mingan facebook.com/ winganNPR twitter.com/





Information centres

250 route Jacques-Cartier

Aguanish

418-533-2228

16 rue Tanguay

418-539-0243

Baie-Johan-Beetz

Additional information:

Tourisme Côte-Nord: 1-888-463-0808 / tourismecote-nord.com Ministry of Forests, Wildlife and Parks: 418-538-2703 Forecast: 418-949-2912

Cover page photo credits:

© Parks Canada / Lévis Landry © Parks Canada / Levis Landry
© Parks Canada / Sophie Valcourt
© Parks Canada

Cette publication est aussi disponible en français.

EMERGENCY -888-762-1422



Make your stay a memorable one

Interpretive activities, evening talks, special events, exhibits, hiking, picnicking, nautical activities, plant and wildlife observation, discovering monoliths and fossils, geocaching, and much more...!

Leave

no trace

Respect protected zones by staying on the trails.

Keep your distance from nesting birds; they are sensitive to disturbances.

Leave your pets at home; they are prohibited on the islands.

Pack out all garbage and keep sites clean.



Accommodation on the islands

Auberge de l'île aux Perroquets

offers an eco-friendly, high-end overnight stay on a remote island, boasting a wealth of natural and cultural heritage.

Campgrounds

For a privileged encounter with nature at

oTENTik

A cross between a tent and a rustic cabin, this type of accommodation is the perfect way for families, friends and couples of all ages to discover the joys of camping without all the muss and fuss.

Ôasis

or couple's getaway in a tear drop-shaped 'duplex' that allows everyone to be at the forefront of the most spectacular landscapes

Enjoy

the salty air

- Camping maps


Are you planning a family vacation? Here are some great ways to keep the kids busy and happy!

Club Parka

Parka encourages little ones to explore, discover, learn and have fun! Some activities are for young kids to do on their own, and others they can do with their family and friends.

Xplorers

Older kids can become Xplorers! A great way to discover and have fun as a family.





Find out more

- Visitor centers
- Visitor Guide
- Hiking maps
- Website
- Park regulations



